The Turtle-Flambeau Scenic Waters
Area (TFSWA) encompasses about
40,000 acres. The diverse topography,
vegetative cover and water resources
offer a wide variety of hunting and
trapping opportunities. Animals you
might see include: deer, bear, ruffed
grouse, woodcock, turkey, snowshoe
hare, raccoon, coyote, bobcat, red fox,
mink, beaver, otter, fisher, muskrat
and a variety of waterfowl.

# **HUNTING OPPORTUNITIES**

The TFSWA offers five trails designated for hiking, and four of those trails offer hunting opportunities — Hidden Rivers Nature Trail (hiking only); Little Turtle Hunter Walking Trail (Mercer Cross Country Ski Association [MECCA] partners with the DNR to maintain these trails); Big Island Hunter Walking Trail; Wilson Hills Hunter Walking Trail; and Deadhorse Hunter Walking Trail (Deadhorse Ruffed Grouse Management Demonstration Area). In the back country, you will also find several miles of old logging roads.

All general hunting and trapping regulations apply within the TFSWA. Please take special note of the following regulations before hunting or trapping on this or other state properties. For more information, see the section "State-owned and State Managed Lands" in the latest deer hunting regulations.

 The TFSWA is located in Deer Management Unit-Iron County; Bear Zone-A, Turkey Zone-7, and the Northern Zones for fisher, otter, waterfowl and bobcat.

# PRIVATE VS. PUBLIC LANDS

Many areas of private land lie scattered within the TFSWA. Care should be taken to stay on state-owned land, and not trespass on adjacent lands without the permission of the landowner. Maps showing the location of public and private land within the TFSWA are available at the Mercer Ranger Station, and also in map boxes located at a number of boat access sites and trailheads throughout the property. You can also explore public lands and identify property boundaries using the DNR's free Hunt Wild Wisconsin App.

# TRAIL ACCESS POINTS

Most trail access points are gated. Please do not park in front of the gates. Access to these gated trails is needed for emergency rescue activities, fire suppression and wildlife management operations.

#### **PRACTICE HUNTER SAFETY**

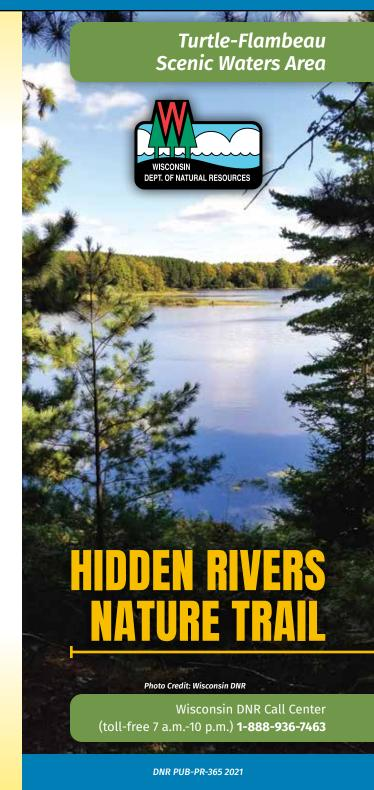
The TFSWA is used by many recreationalists at all different times of the year, hunters should be especially aware of gun and bow safety while hunting. Hunting within 100 yards of a designated trail (not hunter walking trails) or a TFSWA campsite is prohibited.

# ADDITIONAL INFORMATION

For questions about TFSWA, contact the property manager at **715-476-7846**.

In case of emergency, call the Iron County Sheriff at 1-800-243-2131 or dial 911.

In case of non-emergency (or to report a hunting violation), call the Warden Tip Line at 1-800-847-9367.

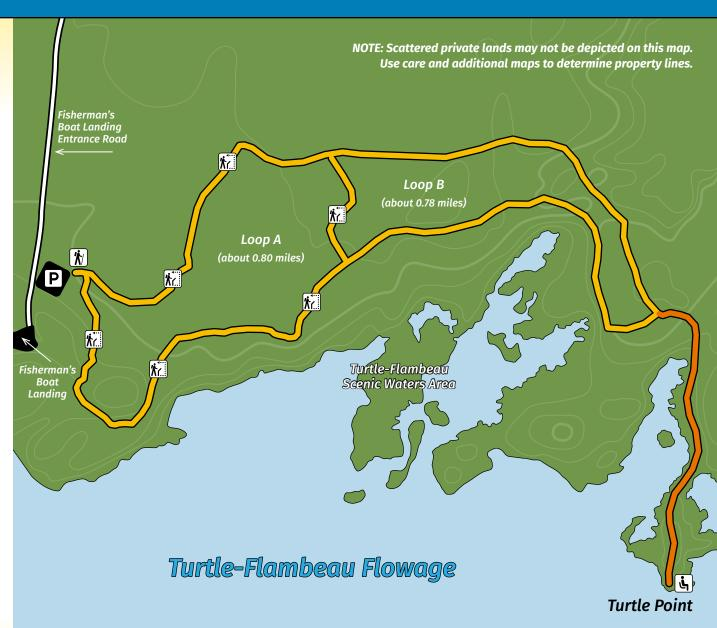


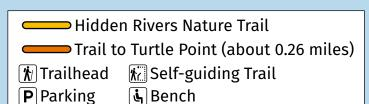
# Turtle-Flambeau Scenic Waters Area · Hidden Rivers Nature Trail



Many people come to the Turtle-Flambeau Flowage seeking a sense of wilderness. What visitors often do not see is that humans have played a vital role in shaping the natural systems of the flowage. Enjoy a leisure walk on the **Hidden Rivers**Nature Trail, take in the natural beauty of the area, and learn how humans have transformed the Turtle and Flambeau Rivers into the environment you experience today. If you are seeking a longer hike, continue on to Turtle Point for breathtaking views of the flowage.









The Wisconsin Department of Natural Resources provides equal opportunity in its employment, programs, services, and functions under an Affirmative Action Plan. If you have any questions, please write to Chief, Public Civil Rights, Office of Civil Rights, U.S. Department of the Interior, 1849 C. Street, NW, Washington, D.C. 20240. This publication is available in alternative format (large print, Braille, etc.) upon request. Please call 608-264-6036 for more information. Note: If you need technical assistance or more information. all the Accessibility Coordinator at 608-267-490 / TTY Access via relav -711.